

Cross-border territorial monitoring: Luxembourg

Thierry Hengen

Policy Advisor on cross-border development and observation

Project manager GIS-GR

Ministry for Energy and Spatial Planning Department of Spatial Planning



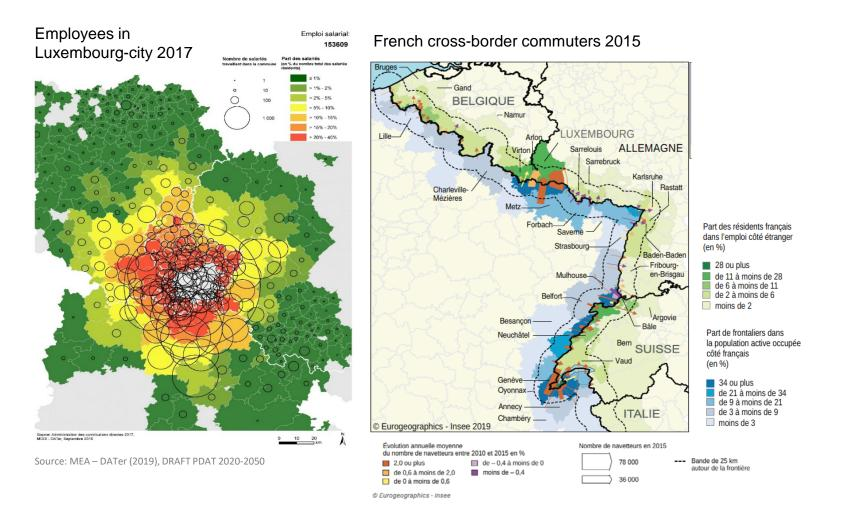
LE GOUVERNEMENT DU GRAND-DUCHÉ DE LUXEMBOURG Ministère de l'Énergie et de l'Aménagement du territoire

Département de l'aménagement du territoire



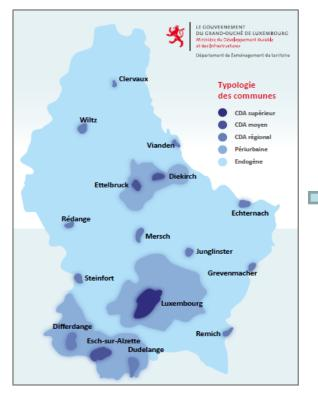
2

 Revision of the Master Programme for Spatial Planning (Programme directeur d'aménagement du territoire, PDAT)





 Revision of the Master Programme for Spatial Planning (Programme directeur d'aménagement du territoire, PDAT)



Typology of municipalities in Lux.

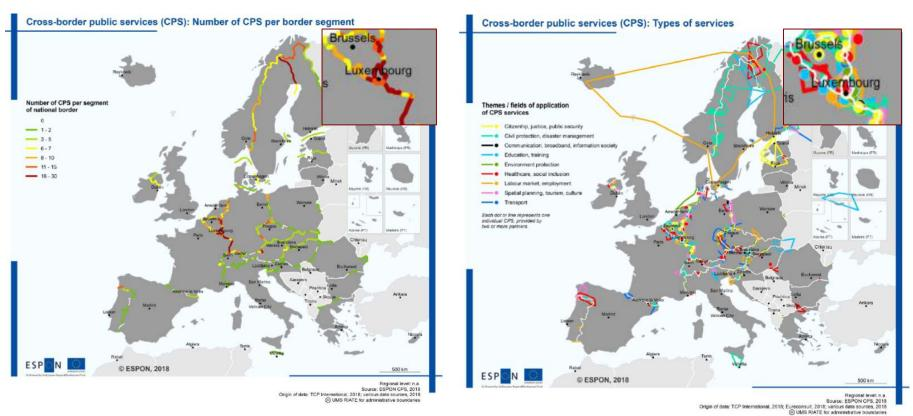
Central locations in the Greater Region (2013)



European level: ESPON projects



Targeted Analysis on Cross-Border Public Services: EU-wide overview on main features of cross-border service provision according to different types of territories (Lead contractor: Spatial Foresight, LU)

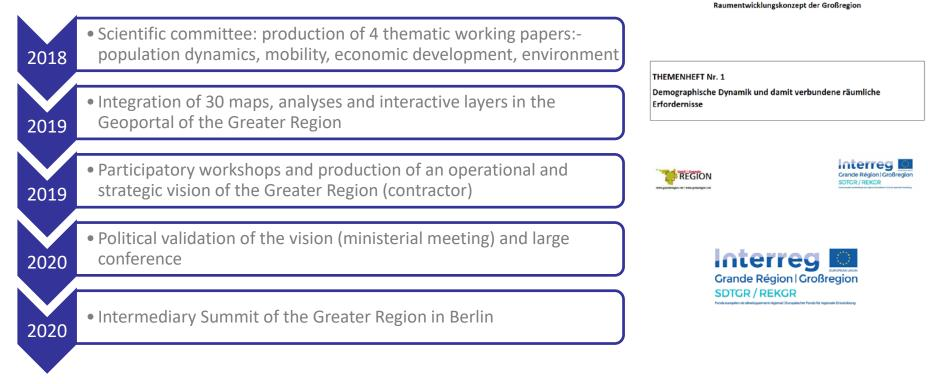


Source: Cross-border Public Services (CPS), Final report 2019

"Almost 42% of all identified CPS are located along borders of the Benelux countries and its neighbours France and Germany"

Greater Region: SDT-GR / REK-GR

- Greater Region Territorial Development Concept (SDT-GR / REK-GR)
- Main project of the working party on spatial planning (Coordinating Committee for Territorial Development)



"Eine grenzüberschreitende Zukunftsvision für die Großregion"

Greater Region: SDT-GR / REK-GR



LE GOUVERNEMENT DU GRAND-DUCHÉ DE LUXEMBOURG

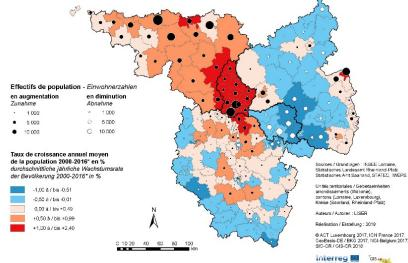
ian 2017

Auteur/Autor : CREAT UCL 2018

Date/Datum : 18/03/2019

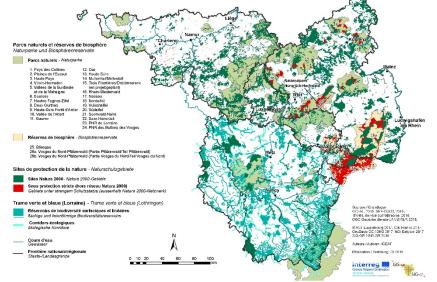
European Commis EUROSTAT 2018

Average annual population growth rate 2000-2016

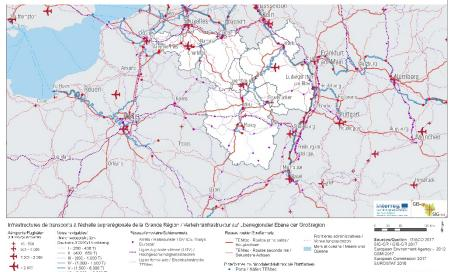


* Lorraine (1999-2015) - Lothringen (1999-2015)

Nature parks and protected areas 2018



Passenger transportation 2018: supraregional level



Pisteformes rouhimodales/Multimodale Platformen Ports / Häfen TENtec

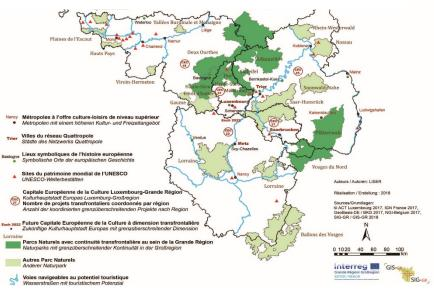
Fluxialo-routo-forroviairo / Fluas-Straße-Schiane

+ 1 501 - 2 500 + 2.005 SIG-tel

Tourist attractiveness in 2018

Laisons maritimes /

Ligno forrov airo / Eisenbahnstreck



Greater Region: GIS-GR

- □ Geographic Information System of the Greater Region (SIG-GR GIS-GR)
- Cross-cutting territorial observation tool of the Summit of the Greater Region
- □ New partnership convention 2019-2023:

15 Wallonie Liberté • Égalité • Fraternité RÉPUBLIQUE FRANÇAISI LE GOUVERNEMENT service public Ostbelgien DU GRAND-DUCHÉ DE LUXEMBOURG Administration du cadastre SPW et de la topographie PRÉFET DE LA RÉGION *MOSFILF GRAND EST Moselle LE GOUVERNEMENT Rheinland Dfalz Rheinland Dfalz DU GRAND-DUCHÉ DE LUXEMBOURG Ministère de l'Énergie et de LANDESAMT FÜR VERMESSUNG UND GEOBASISINFORMATION MINISTERIUM DES INNERN Le Département l'Aménagement du territoire UND FÜR SPORT Département de l'aménagement meuse du territoire **Rheinland**Dfalz Landesamt für Vermessung, Ministerium für Inneres, Bauen und Sport Geoinformation und Landentwicklung Grand STRUKTUR- UND SAARLAND SAARLAND GENEHMIGUNGSDIREKTION ALSACE CHAMPAGNE-ARDENNE LOB NORD

LE GOUVERNEMENT

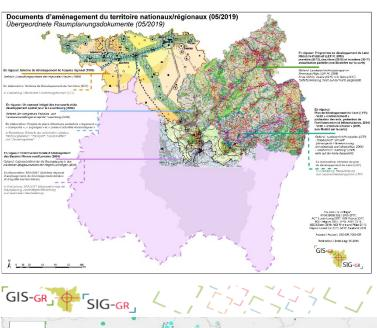
GIS-GR

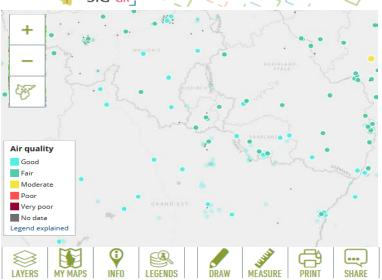
DU GRAND-DUCHÉ DE LUXEMBOURG

SIG-GR

Ongoing works 2019-2020:

- □ Spatial planning:
 - SDT-GR / REK-GR: integration of maps and texts in the geoportal
 - Comparison of spatial planning documents (nationalregional and intercommunal)
- Labour market and demography:
 - Contribution to the publications of the Interregional labour market observatory (OIE/IBA)
 - INTERREG VI A project Senior Activ (indicators on living conditions of elderly people)
- Environment:
 - Real time data on air quality per measuring station
 - Biotope network



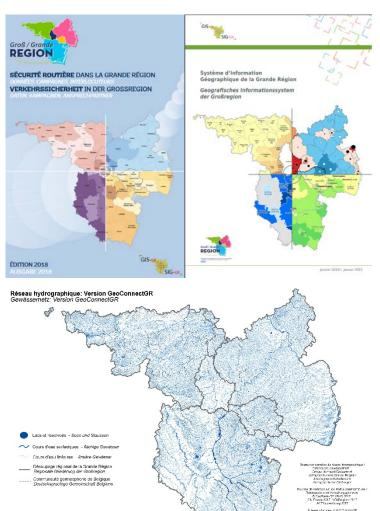


Ongoing works 2019-2020:

- □ Safety and prevention:
 - Brochure on road safety
 - INTERREG VI A project INTERRED: risk management

□ Agriculture:

- Interactive map on the African swine fever (delimitations, fences, localisation of wild boars)
- B-solutions project GeoConnectGR (2018-2019)
 - Harmonized geodata of the hydrographic network of the Greater Region (scale 1:25.000 - 1:50.000)
- Communication:
 - Brochure GIS-GR 01/2019, new edition end 2020
 - Newsletter (first edition 09/2019)
 - Puzzle of the Greater Region (demand interregional parliament)



Greater Region: Geoportal

- Bilingual thematic portal (FR-DE): 13 thematic fields 70 indicators 135 PDF maps and analyses
- Trilingual (EN DE FR) Geoportal: 130 interactive layers
- Ongoing: publication of the data (shape, WMS, GJSON, ...) in the open data portal of Luxembourg
- Next step in 2020: creation of a geocatalogue to improve the accessibility of the data



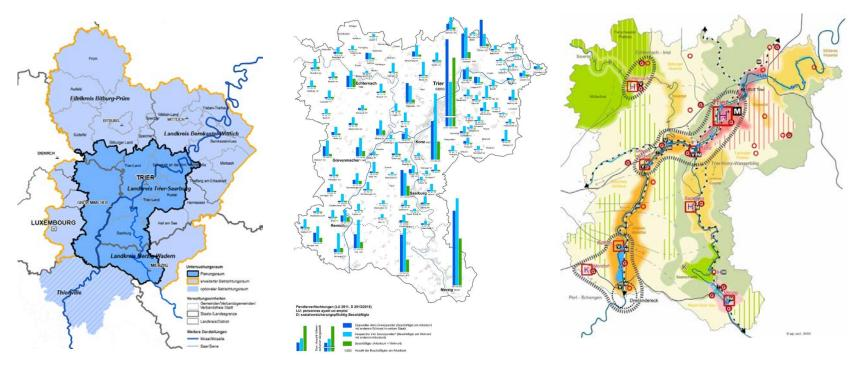
SEVESO-Einrichtungen und Kernkraftwerke 2018

Großregion (REKGR) erstellt wurde.

TEILÊN



- EOM (2016-2018)= territorial development concept of the Upper Moselle valley
 - > Spatial analysis \rightarrow concept \rightarrow recommendations for the implementation (impulse projects)
- One of the 13 recommended impulse projects: strategy for residential building land (Wohnbaulandstrategie)
 - > Objective: determine building land potentials and residential building priorities
 - > Need of a common database for the potential residential land (ongoing study on available data)



LE GOUVERNEMENT

DU GRAND-DUCHÉ DE LUXEMBOURG



- General lack of comparable (statistical) data across countries below NUTS 2-3 scale
- Priority topics: labour market demography, housing and residential mobility, transport and mobility, spatial planning and development, environment energy risks
- Specific needs questions:
- Housing residential mobility:
 - EOM strategy for residential building land: common data basis for potential residential land (based on Raum+ in Rhineland-Palatinate, no data available in Saarland)
 - Residential mobility: Number of former Luxembourgish residents that move to the border regions (due to increased housing prices)
 - Ongoing feasibility study concerning the creation of a Housing Observatory for the Greater Region (LISER, results expected for 03/2020)
- > BBSR-Deutschlandatlas (Germany atlas): cross-border extension of the indicators?